

The St. Croix East End Marine Park: A Guide for Managing Submerged Lands in the U.S. Virgin Islands

Susan Curtis, Program Development Specialist
Paige Rothenberger, Marine Resource Ecologist
Bill Rohring, Assistant Director
VIDPNR / CZM

St. Croix East End Marine Park



The U.S. Virgin Islands' first marine park was established on January 15, 2003

40 YEARS VISION

+ 3 YEARS COLLABORATION




St. Croix East End Marine Park

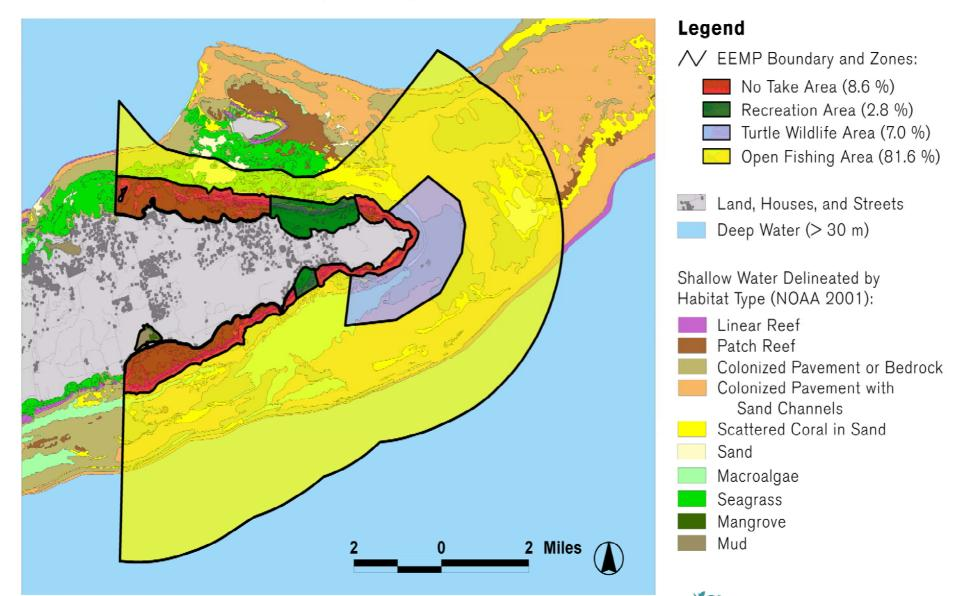
The first component in a territorial marine park system for the USVI

About the STXEEMP

- Multi-use park
- 4 management zones
- $\sim 60 \text{ mi}^2 \text{ area}$
- Incorporates portions of 4 APCs
- Mechanism to implement LAS strategies
- First step toward territorial park system



East End Marine Park (EEMP) Zonation




STXEEMP as Management Tool

Legislation & Regulation

Management,Monitoring &Research

Education& Outreach





LAS Projects

- Implementing Local Action Strategy projects
- RecreationalUse/Overuse LAS
 - Vessel Use Assessment
- Coral reef/biological monitoring program
 - Sustainable Funding Strategy





LAS Projects

Land-Based Sources of Pollution

- Mileage of Unpaved Roads in adjacent watersheds
- Construction Trends
- Pollutant Analysis from cores
- Mapping









LAS Projects

Lack of Awareness

- Pilot Snorkeling Program
- Virgin Islands Network of Environmental Educators
- Coral Reefs Gap Assessment
- Mobile Kiosk
- Mobile Environmental Learning Lab
- Development of an Information Center – Christensted Boardwalk
- STXEEMP Maps and Signage



<u>Lessons Learned</u>

- Expect/plan for learning curve
- Maintain contact with ALL that were involved in the process
 - Support, Support (Community & Political – Local & Federal)
- Don't overreach on projects/grants
- Maintenance is hard work (i.e., don't rest too long)

